

# FURUNO

# Total Control at your Fingertips










Multi Touch Control · Wireless · TimeZero™ · Digital Revolution

## Pinch-To-Zoom

NavNet TZtouch brings you pinch-to-zoom capability, as well as other multi touch gestures for the most intuitive navigation experience.





































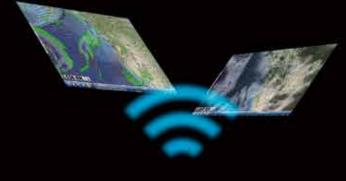
## Tablet & Smartphone Apps

Custom apps allow you to wirelessly view and control TZtouch from iOS and Android™ \*.



# Wireless Hotspot Connectivity

TZtouch has wireless connectivity to hotspots, enabling the ability to download useful updates, such as real-time weather data, via the Internet.



See Page 8 for details >>>

# TZtouch Delivers A Huge Step Forward In Touch Screen Technology

Today's NavNet has come a long way from the first multi function display. Take one look and you will see just how far. A generous 9" or 14.1" display with edge-to-edge glass makes for a clean and stylish installation. The LED backlighting pushes light through every pixel on the screen for remarkable brightness. Anti-reflective glass coating is visible under any lighting condition. Configure the displays with a wide variety of sensors to build a navigation suite that meets your individual requirements.

With the NavNet TZtouch, model TZTBB, the display unit is selectable from virtually any size of wide or non-wide monitor supporting multi touch controls.

#### **Bonded LCD - Clear Readability**

Our bonded LCDs offer a fog-free structural design that has been applied to both the TZT9 and TZT14. This ensures the display will never be affected by water condensation, caused by an air gap between the LCD and the front cover plate.




#### Polarized Friendly - Clearly Remarkable

NavNet TZtouch TZT9 and TZT14 have an LCD screen that does not "black out" when wearing polarized sunglasses, providing clear visibility from virtually any angle.

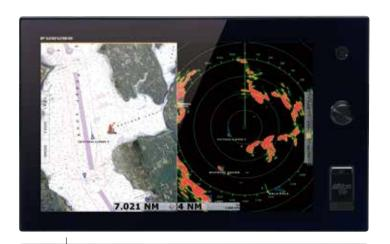








Resolution: WVGA (800 x 480 pixels)
Brightness: 900 cd/m² (typical)



# 14.1" Multi Function Display

Resolution: WXGA (1280 x 800 pixels)
Brightness: 900 cd/m² (typical)





Photo: Multi-touch marine display\*
with TZTBB processor (model MPU-002)
\* Local supply

Multi Function Display Black Box

Supports both wide and non-wide resolutions: 1280 x 720 (16:9), 1280 x 800 (16:10), 1280 x 960 (4:3), 1280 x 1024 (5:4)





## Model **MCU-0**2

#### **Remote Control Unit**

Take control of your NavNet TZtouch series with a remote controller.










Doppler



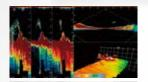


**Ultra High Definition Radar Sensors** 

## FISH FINDER







NavNet TZtouch Net





NEW

AIS Receiver
FA-30
Class-B AIS Transponder
FA-50
Class-A AIS Transponder
FA-170



PC



TIMEZERO Marine Software



CAMERA



IP Camera







Network Satellite Weather and Radio Receiver BBWX3

SiriusXM weather coverage is currently available only in U.S. and Canada. Sirius subscription required.







Marine Entrtainment System MS750 Series



# CAN bus >>>





## INSTRUMENT





# work: Building Block Solution

NavNet TZtouch is built on an Ethernet network, allowing you to add as few or as many components as you desire, along with up to six displays, as well as CAN bus and NMEA2000 devices, to create your perfect navigation suite.

The NavNet TZtouch system is built upon the most advanced chart plotter technology. Add to this a UHD™ Doppler Radar and an FDF™ Fish Finder, along with your choice from a wide variety of sensor options. It is easy to see how a NavNet TZtouch chart plotter display is the genesis to begin building the most sophisticated navigation suite available.

## AUTOPILOT





NAVpilot-700 Series







#### NMEA0183 to CAN bus converter available

The optional IF-NMEA2K2 converts NMEA0183 sentences to FURUNO CAN bus PGNs, enabling conventional NMEA0183 navigation devices to be incorporated into the NavNet TZtouch network.



COMPASS

## REMOTE DISPLAY

## SENSORS



Depth/Speed/Temp Sensor Airmar DST-800



Remote Display **RD-33** 



Satellite Compass SC-30



Integrated Heading Sensor PG-700

# The World's Most Advanced Multi Touch Navigation Interface

With NavNet TZtouch's high-sensitivity, touch screen interface, total control is at your fingertips. Navigation is simplified by using your fingers to zoom and pan around the chart. As soon as your fingers touch the display, taps, pinches and swipes are instantly transformed into action. You will learn your controls so quickly that you'll be up and running in no time. To make operation even easier while underway, adjustments such as range and gain are easily made from either the on-screen touch menu or our patented RotoKey<sup>TM</sup>.





#### **Multi Touch Control**

Furuno elevates marine touch screen technology to an entirely new level with the industry's first multi touch MFD. The use of multi touch technology opens the door to a wide variety of gesture-based commands.

#### Touch... and Go Menu Selection

Be more hands-on with our easy-to-understand touch screen interface. You'll have full control of each component connected to the network right at your fingertips.

#### RotoKey™

NavNet's revolutionary RotoKey<sup>™</sup> now merges the power and versatility of touch screen control with an easy-to-use rotary knob. One turn of the RotoKey<sup>™</sup> gives you instant access to full control of NavNet TZtouch.

For the Blackbox model, the RotoKey<sup>™</sup> menu will appear with one tap on the display.



#### **Home Key**

By simply pressing the Home key, you'll gain immediate access to your carousel of customized display configurations. The Home screen is where you can find, select, and custom build the presentation modes you want to display. For TZTBB, Home icon is displayed on the screen.



#### **Dual SD Card Slot**

# Get Connected With Our Wireless Interface

Engineered to utilize the latest technology, NavNet TZtouch opens the door to cutting edge wireless LAN features, such as tablet and smartphone apps, real time weather data, software updates and more.

Visit the Apple App Store to download these FREE apps to view and control NavNet TZtouch.

#### **NavNet Remote App**

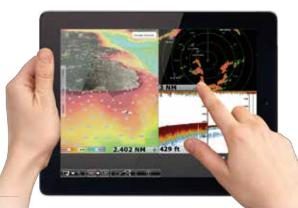
Take full control of your NavNet in a whole new way. The TZtouch Remote app allows you to operate your system remotely with a smart device wireless LAN, when connected to the network.

NavNet Remote App is available for tablets (more than 7 inches) only.











#### NavNet Viewer App

Conveniently view information shared wirelessly by the NavNet TZtouch network on your mobile products. As one of the features, you can flick through instrument pages to view key navigational information, such as Depth, Temp, Wind, COG, Fish Finder display and much more.







## **NavNet Controller App**

Wirelessly control any NavNet TZtouch MFD with touch controls. With a scroll pad, cursor pad and dedicated keys within the app, controlling NavNet TZtouch is simple and straightforward.













#### **Marine Weather Forecast**

The weather tool is completely free and easy to use, giving you unlimited access to weather forecasts worldwide 24 hours a day provided by NavCenter. Select geographic coverage,

data type, period of time, and then choose how to receive the file. NavNet TZtouch provides up to 16 days of weather forecasting.







#### NavNet TZtouch Radar Sensor Options


Sensor Lineup				_	
Delisor Ellieup	DRS4DL	DRS4D-NXT	DRS6A X-Class	DRS12A X-Class NEW	DRS25A X-Class NEW
Output Power	4 kW	Solid-state, 25 kW	6 kW	12 kW	25 kW
Size	19 inch	24 inch	3.5 ft/4 ft/6 ft	4 ft/6 ft	4 ft/6 ft
Antenna Type	Radome	Radome	Open	Open	Open
Horizontal	5.2°	3.9°	2.3°/1.9°/1.4°	1.9°/1.4°	1.9°/1.4°
Beam Width Vertical	25°	25°	22°/22°/22°	22°/22°	22°/22°
Max. Range	36 nm	36 nm	96 nm	96 nm	96 nm
48 rpm Capability	-	<b>✓</b>	<b>✓</b>	<b>✓</b>	<b>✓</b>
	Head-up,	Head-up, North-up*, Echo Trail,	Head-up, North-up*,	Head-up, North-up*,	Head-up, North-up*,
Functions	North-up*	Target Analyzer, Bird mode,	Echo Trail, Bird mode,	Echo Trail, Bird mode,	Echo Trail, Bird mode,
		Fast Target Tracking, AIS	Fast Target Tracking, AIS	Fast Target Tracking, AIS	Fast Target Tracking, AIS
Dual Range Scanning	-	(Range is limited to 12 nm)	•	•	•
ARPA	-	•	•	•	•
System version reguired	4.11	4.21	4.21	5.01	5.01

<sup>\*</sup> Heading input required. \*\* Not available for 12 V.The radar antenna complies with IEC62252 Ed. 1:2004 (Clauses 4.33, 5,33, Annex D) relevant to radio characteristic.



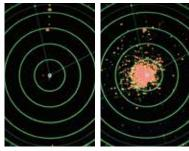
#### Target Tracking/AIS

Automatic radar plotting utility is one of the standard features of the NavNet TZtouch radar. Up to 30 targets can be simultaneously acquired and tracked for heading and speed. AIS target tracking is accomplished when interfaced with a FA-30/50/170 AIS unit.



#### Real-Time Digital Auto Gain/Sea Controls

NavNet TZtouch employs revolutionary real-time digital auto Gain/Sea controls to deliver a crystal clear radar presentation. With this new technology, NavNet TZtouch computes and applies an adaptive omni-directional anti-clutter filter with variable intensity according to bearing.

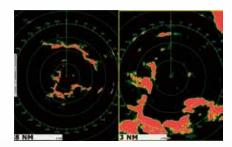


Auto Gain/Sea Controls On

Auto Gain/Sea Controls Off

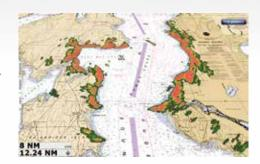
## Real-Time Dual Range Radar Presentation with **Dual Progressive Scan**

NavNet TZtouch's simultaneous scanning technology allows dual progressive scan to display and update two radar pictures, both long and short range, at the same time as opposed to alternate update methods of typical conventional dual range radar. Autonomous control over gain and anti-clutter can be performed on each radar presentation.



#### **Radar-Chart Overlay**

A Radar image can be overlaid onto the chart screen. Not only is this possible with the conventional 2D chart format, but it can also be projected onto a 3D chart presentation. Radar range scales in the radar chart overlay entirely depend on the range scales in the chart presentation, allowing you to view the radar image on the chart information at any magnification level you desire. (An appropriate heading sensor is required.)

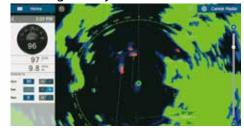


#### DRS4D-NXT, the NXT step in Radar technology

Solid-State Radar with pulse compression, Target Analyzer and Fast Target Tracking™ utilizing Doppler technology. Combined with FURUNO exclusive RezBoost™ technology for echo sharpening, DRS4D-NXT packs the performance of an open array radar, in a compact 24" radome.

Target Tracking<sup>™</sup> automatically show you hazardous targets by displaying them in bright red. Stationary targets are displayed in green.

#### New Target Analyzer function\*




With Target Analyzer, hazardous targets are displayed in red

#### Fast Target Tracking™

It only takes a few seconds after a target has been selected until a speed and course vector is displayed. With accurate tracking information, estimation of other vessel's course and speed is greatly simplied.

With Fast Target Tracking<sup>™</sup> activated, any vessel approaching yours will automatically display a target vector, as well as sound an alarm\*. Up to 100 targets can be displayed simultaneously.

\*CPA/TCPA alarm setting required.



Approaching vessel with target vector

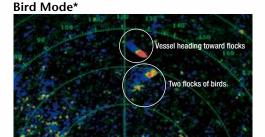
#### X-Class series a whole new class of Radar

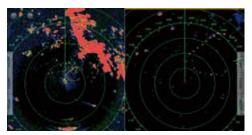
Pushing the boundaries of what is possible with conventional Radar technology, X-Class series mark yet another leap forward for FURUNO. Improved in almost all aspects, X-Class Radar features improved short range detection as well as an impressive long range detection of up to 96 nautical miles. And that's not all, the new "Bird Mode" gives you incredible bird detection performance.

- \*1 TZtouch version 4.21 or later is required.
- \*2 Bird mode is also available with DRS4D-NXT.



The radar detects and distinguishes several small yatchs with high accuracy.





Bird mode and navigation mode can both be displayed via a simultaneous dual mode scanning. Possibility to track the birds while navigating safely \* DRS X-Class Series

<sup>\*</sup> TZtouch version 4.21 or later is required.



Sensor Lineup	DEE4 LIND	DEE4	PPP04	DEE2	DEE OR OR
	DFF1-UHD	DFF1	BBDS1	DFF3	DFF-3D NEW
Frequency	Dual frequency 50±20 and 200±25 kHz		equency Id 200 kHz	The synthesized transducer works with dual frequencies between 28 and 200 kHz	165 kHz
Range Scale		Customized upto 1,200 m Customized upto 1,5		Customized upto 1,500 m	Up to 1,200 m
ACCU-FISH™	Available			N/A	
<b>Bottom Discrimination</b>	Available	N/A	Available	N/A	N/A
TruEcho CHIRP	Available	N/A	N/A	N/A	N/A
Display Mode	Auto (Fishing/Cruising/Manual), Bottom Zoom, Bottom Lock, A-Scope			Triple/Single Beam Sounder, Side Scan, Cross Section,3D history	
Power Supply	12-24 VDC				
Transducers	1 kW	600 V	//1 kW	1, 2 or 3 kW	800 W
					Coming one





#### FURUNO Digital Filter (FDF™) Fish Finder

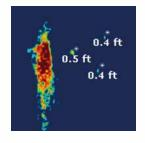
FURUNO Digital Filter (FDF™) fish finders feature advanced filtering capabilities and digital auto tuning, which eliminates noise. FURUNO FDF™ fish finders deliver the ability to spot individual fish with clarity, accuracy and detail. Whether in shallow or deep water, FURUNO FDF™ fish finders give you what you would expect from a fish finder at all times.



#### **ACCU-FISH™** (Fish Size Analyzer)

FURUNO's award winning network fish finders offer a unique fish size analyzer function, ACCU-FISH $^{\text{TM}}$ .

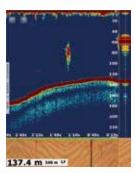
The ACCU-FISH™ algorithm analyzes echo returns to compute individual fish size and display it on the screen.





# Bottom Discrimination Display — BBDS1/DFF1-UHD

Utilizing input from the Network Fish Finders BBDS1 or DFF1-UHD, the bottom discrimination display will be shown in the following four categories; "Rocks", "Gravel", "Sand" and "Mud", either in dedicated graphics or colors with corresponding probability. This information is helpful in spotting rich fishing grounds where you can boost your catch of the day.




#### Multi-Beam Sonar

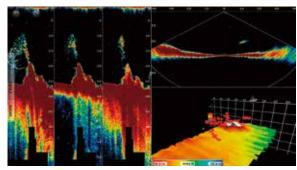
#### Innovative tool for exploring a wide range of water column and seabed

New Multi-Beam Sonar model DFF-3D gives you real-time 120 port-starboard view of the water column and seabed up to 200m depth\*. The DFF-3D allows you to explore fishing spots and find fish in deep water by far faster than conventional single beam sounders. On the other hand, the main beam penetrate right under the boat at a depth of approximately 300 m\*. Installation is made easy, thanks to a compact transducer design. The built-in motion sensor gives you clear images under your boat even in rough water.


<sup>\*</sup> Maximum depth dependent on installation, bottom type and water conditions.



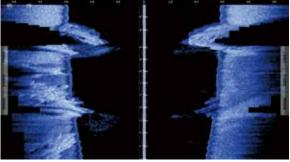
Scanning image of Multi-Beam Sonar



Triple Beam Sounder+Cross Section+3D history



3D history



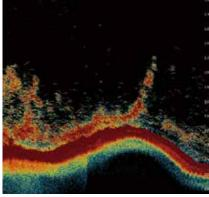
Side Scan



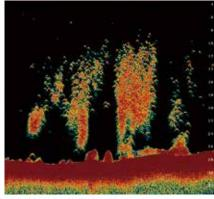
Up to 10 times sharper image than conventional FDF\*2

#### Find More Fish With TruEcho CHIRP™ Fish Finder

An advanced technology for both professional and enthusiast fishermen. Designed to operate across a wide range of frequencies utilizing a broadband transducer, the TruEcho CHIRP™ network fish finder delivers significant advantages in signal clarity and target definition. Due to the constant sweep of frequencies the TruEcho CHIRP™ network fish finder is capable of gathering more and higher quality data than a traditional single frequency fish finder. The clear presentation marks individual game fish and bait fish, even when tightly schooled together.



High Frequency CHIRP



Low Frequency CHIRP

<sup>\*2</sup> TruEcho CHIRP™ performance may vary depending on depth, range and signal frequency used.

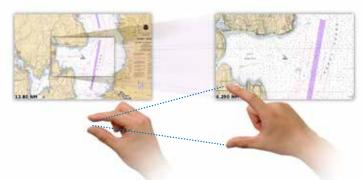
# Nothing Is faster Than TimeZero™



NavNet TZtouch TimeZero™ technology delivers chart processing like you've never seen before – seamless chart handling, zooming and panning without the screen disappearing. TimeZero™ technology redefines the meaning of stress-free operation by smoothing out your chart handling actions.

#### The Only Acceptable Wait Time is Zero: TimeZero™ Technology Changes Your Perspective on Chart Redraw

Equipped with powerful TimeZero™ technology, NavNet TZtouch will completely transform the way you navigate. You can scroll, pan, zoom in/out with a smooth, fast and seamless graphics engine. Navigating in a fully 3D environment offers you a true perspective and wider area of view around the ship, which allows you to better plan your routes, while TimeZero™ technology updates the information on your screen with virtually no redraw.







Scan above code for more details about Chart Plotter.

# Chart Plotter

NavNet TZtouch is the only chart plotter on the market that provides users the ability to choose from official NOAA raster and vector charts, or optional "C-Map" and "Datacore by Navionics" vector cartography, etc. Fully integrating a cutting-edge data algorithm with a high-resolution image processing technique, MapMedia delivers digital navigation charts and satellite photography with absolute clarity. MapMedia vector and raster charts are built upon 3D architecture, which is smoothly integrated with NavNet's TimeZero™ technology.







2D Raster

2D Vector

3D Raster with Satellite Photo

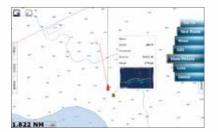
#### Satellite PhotoFusion™

You can load any two ultra-wide high-resolution satellite photo areas at your convenience. Land areas (zero depth) are completely opaque, so these areas are displayed as high-resolution satellite photos on the chart. As the depth increases, the satellite photography becomes more transparent. This allows you to see where the shallows end and the deeper water begins, while still allowing the raster or vector chart to be visible.



#### **Screen Capture With Event**

When an event is entered on the plotter display, a screen capture image can be saved with the point. Tapping the saved point, a screenshot appears in a pop-up window. Any screenshots (ex. Fish Finder, Radar) can be included to customize with your own plotter information.



#### **Fuel Max Range**

When a route is activated, NavNet TZtouch will display a pump icon at the spot on the route, where it is predicted that the fuel supply will be exhausted.





The tank level display also available on the instrument page.

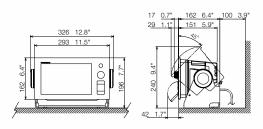
# Specifications



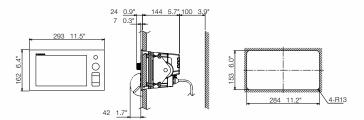


Multi Function Display	ТZТ9
DISPLAY UNIT	
Туре	Color TFT multi touch LCD
Screen Size	9" wide
Screen Resolution	WVGA 800 x 480
Screen Brightness	900 cd/m <sup>2</sup> (typical)
Language	English (US & UK), French, Spanish, German, Italian, Portuguese, Swedish, Danish, Norwegian, Finnish, Greek, Chinese, Japanese
CHART PLOTTER	
Cartography	MapMedia mm3d chart (C-MAP/Navionics/NOAA)
	30,000 user points
Memory Capacity	30,000 points for ship's tracks
	200 planned routes (500 points per route)
Alarms	Anchor Watch, XTE, Proximity, Depth, Temperature, Speed, etc.
RADAR	
Display Modes	Head-up, North-up* *Heading input required.
Echo Trail	Interval: 15 s, 30 s, 1 min, 3 mins, 6 mins, 15 mins, 30 mins and continuous
Target Tracking	30 Targets* *Heading input required.
INTERFACE	
CAN bus	1 Port
LAN	1 Port (100 BASE-TX)
USB	1 Port (USB2.0)
Video Output	1 Port (DVI-D)
Video Input	2 Ports (NTSC/PAL)
SD Card Slot	2 Slots (SDXC card - supports upto 128GB)
ENVIRONMENT	
Temperature (IEC60945)	-15°C to + 55°C
Waterproofing	IP56 (with connector cover), IP22 (with connector boot)
POWER	
Power Supply	12-24 VDC
Power Consumption	42 W (3.5 A - 1.8 A)


 $\begin{array}{ll} \textbf{Multi Function Display} \text{ (Table-top Mount) TZT9} \\ 4.7 \text{ kg} & 10.4 \text{ lb} \end{array}$ 



 $\begin{array}{ll} \textbf{Multi Function Display (Flush Mount) TZT9} \\ 4.5 \ \text{kg} & 9.9 \ \text{lb} \end{array}$ 

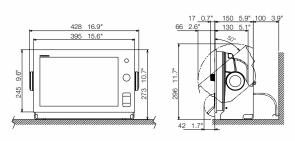


## Model TZT14

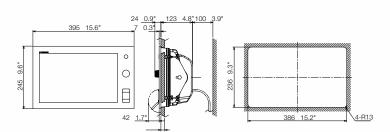


Multi Function Display	TZT14		
DISPLAY UNIT			
Type	Color TFT multi touch LCD		
Screen Size	14.1" wide		
Screen Resolution	WXGA 1280 x 800		
Screen Brightness	900 cd/m² (typical)		
Language	English (US & UK), French, Spanish, German, Italian, Portuguese, Swedish, Danish, Norwegian, Finnish, Greek, Chinese, Japanese		
CHART PLOTTER			
Cartography	MapMedia mm3d chart (C-MAP/Navionics/NOAA)		
	30,000 user points		
Memory Capacity	30,000 points for ship's tracks		
	200 planned routes (500 points per route)		
Alarms	Anchor Watch, XTE, Proximity, Depth, Temperature, Speed, etc.		
RADAR			
Display Modes	Head-up, North-up* *Heading input required.		
Echo Trail	Interval: 15 s, 30 s, 1 min, 3 mins, 6 mins, 15 mins, 30 mins and continuous		
Target Tracking	30 Targets* *Heading input required.		
INTERFACE			
CAN bus	1 Port		
LAN	3 Ports (100 BASE-TX)		
USB	1 Port (USB2.0)		
Video Output	1 Port (DVI-D)		
Video Input	2 Ports (NTSC/PAL)		
SD Card Slot	2 Slots (SDXC card - supports upto 128GB)		
ENVIRONMENT			
Temperature (IEC60945)	-15°C to + 55°C		
Waterproofing	IP56 (with connector cover), IP22 (with connector boot)		
POWER			
Power Supply	12-24 VDC		
Power Consumption	60 W (5.0 A - 2.5 A)		

 $\begin{array}{ll} \textbf{Multi Function Display} \text{ (Table-top Mount) TZT14} \\ \textbf{8.0 kg} & \textbf{17.6 lb} \end{array}$ 



Multi Function Display (Flush Mount) TZT14 7.1 kg 15.6 lb



# Specifications

## Model TZTBB

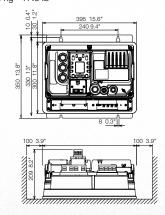




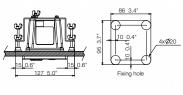
Multi Function Display Black Box	ТΖТВВ		
DISPLAY UNIT			
Type	Custom multi touch monitor of your choice		
Screen Size	<del>-</del>		
Screen Resolution	Supports both wide and non-wide resolutions: 1280 x 720 (16:9), 1280 x 800 (16:10), 1280 x 960 (4:3), 1280 x 1024 (5:4)		
Screen Brightness	_		
Language	English (US & UK), French, Spanish, German, Italian, Portuguese, Swedish, Danish, Norwegian, Finnish, Greek, Chinese (simplified chinese characters), Japanese		
CHART PLOTTER			
Cartography	MapMedia mm3d chart (C-MAP/Navionics/NOAA)		
Memory Capacity	30,000 user points 30,000 points for ship's tracks 200 planned routes (500 points per route)		
Alarms	Anchor Watch, XTE, Proximity, Depth, Temperature, Speed, etc.		
RADAR			
Display Modes	Head-up, North-up* *Heading input required.		
Echo Trail	Interval: 15 s, 30 s, 1 min, 3 mins, 6 mins, 15 mins, 30 mins and continuous		
Target Tracking	30 Targets* *Heading input required.		
INTERFACE			
CAN bus	1 Port		
LAN	3 Ports (100 BASE-TX)		
USB	6 Ports (USB2.0)		
Video Output	2 Ports (DVI-D)		
Video Input	2 Ports (NTSC/PAL)		
SD Card Slot	2 Slots (SDXC card - supports upto 128GB)		
ENVIRONMENT			
Temperature (IEC60945)	-15°C to + 55°C		
Waterproofing	Processor unit: IP22 Switch box: IP56 (front panel)		
POWER			
Power Supply	12-24 VDC		
Power Consumption	43.2 W (3.6 A - 1.8 A - including switch box)		

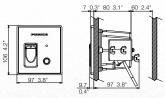
# Multi Function Display Black Box TZTBB MPU-002

8 kg 17.6 lb



**Switch Box PSD-002** 0.75 kg 1.7 lb

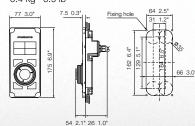




# Remote Control Unit MCU-002 (option) 0.14 kg 0.3 lb



Remote Control Unit MCU-004 (option) 0.4 kg 0.9 lb



# WWW.NAVNET.COM





Whenever you require any information about NavNet series, just visit our web site (www.navnet.com), solely dedicated to current and prospective users of NavNet series.

At NavNet.com, you can access the contents with in-depth product information from various angles, including demonstration videos, introduction to the product, product specifications, training videos, user interviews, and much more!





## Product Awards

Since the product's debut in February 2012, many accolades have been awarded to NavNet TZtouch all over the world, in recognition of its design excellence. Here is a list of the awards that NavNet TZtouch has won.

#### National Marine Electronics Association (NMEA) award

Category: The "Best Navigation" and the "Best Radar" 2012, 2013, 2014, The US



#### Special Mention of the DAME award — Design Award METS Competition

Category: Marine electronics & Marine related software November 2012, the Netherlands

"Product of the Year" by British Marine Electronics Association (BMEA)

October 2012, The UK

#### Chuck Husick Technology Award by Ocean Navigator magazine

October 2012, The US

#### The "Connex Most Innovative International Product" award

June 2012, The New Zealand



Beware of similar products

Apple, Apple logo, are trademarks of Apple Inc., registered in the U.S. and other countries. App Store is a service mark of Apple Inc. Android and Google play logo are trademarks of Google Inc.

Ålesund, Norway www.furuno.no

All brand and product names are registered trademarks, trademarks or service marks of their respective holders.

FURUNO ELECTRIC CO., L Nishinomiya, Hyogo, Japan www.furuno.com FURUNO U.S.A., INC. Camas, Washington, U.S.A. www.furunousa.com FURUNO (UK) LIMITED Havant, Hampshire, U.K. www.furuno.co.uk

**FURUNO ELECTRIC CO., LTD.** 

FURUNO FRANCE S.A.S.
Bordeaux-Mérignac, France
www.furuno.fr

FURUNO ITALIA S.R.L. Gatteo Mare, Italy www.furuno.it FURUNO ESPAÑA S.A. Madrid, Spain www.furuno.es FURUNO DANMARK A/S Hvidovre, Denmark www.furuno.dk FURUNO NORGE A/S FURUNO SVERIGE AB
Västra Frölunda, Sweden
www.furuno.se
FURUNO FINLAND OY
Espoo, Finland
www.furuno.fi
FURUNO POLSKA Sp. Z o.o.
Gdynia, Poland
www.furuno.pl
FURUNO EURUS LLC
St. Petersburg, Russian Federation
www.furuno.com.ru

FURUNO SINGAPORE PTE LTD
Singapore
www.furuno.sg
FURUNO DEUTSCHLAND GmbH
Rellingen, Germany
www.furuno.de
FURUNO HELLAS S.A.
Piraeus, Greece
www.furuno.gr
FURUNO (CYPRUS) LTD
Limassol, Cyprus
www.furuno.com.cy

FURUNO CHINA CO., LTD.
Hong Kong
www.furuno.com/cn
FURUNO SHANGHAI CO., LTD.
Shanghai, China
www.furuno.com/cn

SPECIFICATIONS SUBJECT TO CHANGE WITHOUT NOTICE

10-J-1702PDF Catalogue No. CA000001089