### FURUN

# 7" WIDE GPS/WAAS CHART PLOTTER

GP-1870 Model GP-1870F Model



7" WIDE GPS/WAAS COLOR **CHART PLOTTER** GP-1870



















C-MAP 4D
Digital Charts that grow with your boating needs.















# Compact, Connected and Multifunctional



Photo: GP-1870F

- Bright 900 cd/m<sup>2</sup> LCD gives excellent readability even in direct sunlight
- The LCD and the AR glass are bonded together to ensure no fogging issues
- Clear visibility even when wearing polarized sunglasses
- Internal GPS antenna for simple and easy installation
- Standard C-Map 4D chart<sup>3</sup> available on SD card
- RotoKey<sup>TM</sup> revolving menu and familiar point-and-click operation
- Internal memory: Waypoint/Track 30,000 points, Route 1,000 routes
- Easy-Routing function: Automatically create a route
- GP-1870/1870F have built-in Wireless LAN, downloading up-to-minute weather service "C-Weather" by Jeppesen Marine<sup>3</sup>, via Internet.

#### **GP-1870F** features

- Equipped with FURUNO's latest digital fish finder technology
  - Bottom Discrimination Function4
  - ACCU-FISH<sup>TM</sup> A unique fish size analyzer
- Post-processing Gain Control applied to all echoes displayed on the screen
- White Line function Discriminates fish lying near the bottom

#### Wirelessly connect to your iOS devices



The GP1870/1870F connects to your iOS devices using the app "Jeppesen Marine Plan2Nav" over a wireless ad-hoc connection<sup>5</sup>.

#### Polarized Friendly - Clearly Remarkable

The GP-1870 series has an LCD screen that does not "black out" when wearing polarized sunglasses, providing clear visibility from virtualy any angle.





Conventional Models

GP-1870 GP-1870F

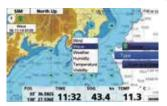
#### ● RotoKey™

The RotoKey™ has a two-fold function. Rotate the knob for a finely stepped zoom control. Push the knob to get full access to GP-1870/1870F controls.



#### C-Weather information<sup>3</sup>

C-Weather data can be downloaded from Jeppesen.com to the GP-1870/ 1870F. Wind, Wave, Weather, Humidity, Temperature and Visibility (fog) information can be displayed on screen.



#### Bonded LCD - Clear Readability

Our bonded LCDs offer a fog-free structural design. This ensures that the display will never be affected by water condensation, caused by an air gap between the LCD and the front cover plate.

#### Bottom Discrimination feature<sup>4</sup>

The GP-1670F/1870F Bottom Discrimination feature enables the fish finder to indicate if a major component of the bottom is mud, sand, gravel or rocks.



#### Easy Replacement from legacy models

Optional bezel kit is available allowing for easy replacement from Furuno GP-1650, GP-1850 and GP-7000 series.



#### ACCU-FISHTM indentifies individual fish with size or depth indication and fish symbol

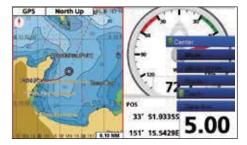
Individual fish size is culculated from echo strength. ACCU-FISH $^{\rm TM}$  can detect the fish size of 10 of 199 cm, in the depth of 2 to 100 m.



#### Dual Range Chart Display

In "Dual Range Chart Display" mode, the GP-1870/1870F displays dual charts, both long and short range, at the same time.

#### Plotter + SOG + Rotokey



#### Easy-Routing



#### East-Routing function

The Easy-Routing Technology analyzes the high-quality C-MAP 4D data, works out the shortest route and then checks and displays hazards in each leg of the journey. Enter start and end points along with specific boat parameters and automatically receive waypoints of the shortest route. The technology highlights potential hazards and displays varying levels of alerts for each segment of the route and allows you to manually adjust the route.

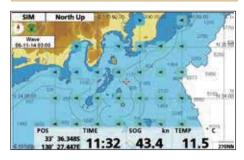
# Plotter + Fish Finder<sup>6</sup> (ACCU-FISH and Bottom Discrimination)



#### Dual range chart display



#### C-Weather information<sup>3</sup> (Wind)



- 1 New software version 2.01 required.
- 2 iOS version 4.3 and later.
- 3 Please visit www.jeppesen.com for further information.
- 4 Thru-hull transom transducer mount required.
- 5 The GP1870/1870F accepts one (1) connection at a time, multiple iOS devices can not be connected simultaneously.
- 6 GP-1870F only.

### 5P-1870/1870F

#### DISPLAY UNIT

Memory Capacity

Interface

Screen Type Color TFT LCD 7" WIDE Screen Size

Screen Resolution 800 x 480 pixels (WVGA) 900 cd/m2 (typical) Screen Brightness

English (US & UK), French, Spanish, German, Language

Italian, Portuguese, Danish, Swedish, Norwegian, Finnish, Greek, Japanese, Chinese,

Russian, Thai, Vietnamese, Polish, Bahase

Malaysia, Bahasa Indonesia

Course plot, Nav Data, Instruments\*, Engine **Display Modes** 

monitor\*, Anemometer\*, Fuel level gauge\*,

GPS status, Fish finder\*\*

\*External sensors required \*\*GP-1870F only 30,000 points for ship's track and wayponts

1,000 planned routes (Max. 50 points per

route) 5,000 quickpoints CAN bus: 1 port

Mini USB\*: 1 port (2.0) \*for maintenance only

SD card Slot: 1 slot (Acceptable up to 32 GB)

Chart C-MAP 4D

Other Functions AIS target display\* \*AIS sensor required

Temperature -15°C to +55°C

Waterproofing IP56 **Power Supply** 12-24 VDC

Consumption Current GP-1870: 0.6 - 0.3 A

GP-1870F: 1.0 - 0.5 A (When 600 W transducer used)

■ GPS / SBAS (WAAS/EGNOS/MSAS)

Receiving Type GPS: 50 channels SBAS: 1 channel

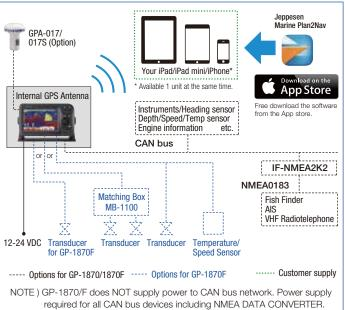
Receiving Frequency L1 (1575.42 MHz)

Accuracy

Internal antenna: GPS 10 m Max / MSAS 7 m Max External antenna\*: GPS 10 m Max / MSAS 7 m Max

\*GPA-017 (Option)

Time to First FIX 90 s (cold start) 999 Kn Tracking Velocity



■ FISH FINDER (for GP-1870F only)

Transmit Frequency 50/200 kHz 600 W or 1 kW\* Transmission

\*Matching box MB-1100 required for certain transducers

5 - 1,200 m, shift: 0 - 1,200 m Display Range

ACCU-FISH\*, Auto (Fishing/Cruising/Manual), Extension Mode

A-Scope, Marker Zoom, Bottom Zoom, Bottom

Lock, Bottom Discrimination\*

Picture Advance 7 steps: 2/1, 1/1, 1/2, 1/4, 1/8, 1/16, stop

\*In some instances, bottom component or fish size indicated on the GP-1870F may differ from its actual size or structure. Please carefully read the operation manual prior to using this feature.

#### EQUIPMENT LIST

Display unit GP-1870/1870F, Installation materials and standard spare parts

#### OPTIONS

• GPS antenna GPA-017/017S • Antenna cable assembly • NMEA2000 heavy cable assembly • Mast mounting kit • Junction box • In-line Terminator • NMEA2000 interface unit • NMEA data converter

- Waterproof cap Termination Resistor NMEA2000 light cable assembly
- Cable assembly Mini/micro T-connector L-angle mounting base
- Handrail mounting base Rectifier T-connector Inner hull mounting kit\* • Matching box\* • Speed/Temperature sensor\* • Temperature sensor\* \*for GP-1870F only

#### ■ TRANSDUCER OPTIONS (for GP-1870F only)

600 W 1 kW\*

• 50/200-1T • 50B-6B

• 520-5MSD (Bronze) • 520-5PSD (Plastic)

• 200B-5S • 50B-6

• 525-5PWD (Plastic)

\*Matching box MB-1100 required for certain transducers

#### NMEA DATA CONVERTER < IF-NMEA2K2 >

Furuno's NMEA DATA CONVERTER is a compact interface unit, that converts NMEA 0183 data into CAN bus/NMEA2000 data and vice-versa. Control data such as Heading and Rate-of Turn can be translated in high speed conversion rate.



IF-NMEA2K2

GP-1870 / GP-1870F Bracket Mount Flush Mount 1.5 kg 3.3 lb 1.3 kg 2.9 lb 993.9" 124 4.9" 14 43⊥56 271 10.7" 0.6" 99 3.9 7 2.2 252 10.7 252 9.9" 5.8" 168 148 4-Ø6 245 9.6 91 3.6" 238 9.4 4-R16 230 9.1" 5.2 15 2 132 Cutout for flush mount Apple, the Apple logo, iPad, iPad mini and iPhone are trademarks of Apple Inc.

SPECIFICATIONS SUBJECT TO CHANGE WITHOUT NOTICE PLEASE READ MANUAL BEFORE USING THE UNIT

#### FURUNO ELECTRIC CO., LTD.

Beware of similar products

Nishinomiya, Hyogo, Jap www.furuno.com **FURUNO U.S.A., INC.** 

Camas, Washington, U.S.A www.furunousa.com **FURUNO (UK) LIMITED** 

Havant, Hampshire, U.K. www.furuno.co.uk **FURUNO FRANCE S.A.S.** ww.furuno.fr

## FURUNO ITALIA S.R.L. Gatteo Mare, Italy www.furuno.it

registered in U.S. and other countries. App store is a service mark of Apple Inc.

**FURUNO ESPAÑA S.A.** 

**FURUNO DANMARK A/S** 

Hvidovre, Denmark www.furuno.dk **FURUNO NORGE A/S** lesund, Norway ww.furuno.no

### **FURUNO SVERIGE AB**

**FURUNO FINLAND OY** 

FURUNO POLSKA Sp. Z o.o. Gdynia, Poland www.furuno.pl

**FURUNO EURUS LLC** imassol, Cyprus ww.furuno.com.cy

#### FURUNO SINGAPORE PTE LTD

Singapore www.rico.com.sg **FURUNO DEUTSCHLAND GmbH** 

www.furuno.de **FURUNO HELLAS S.A.** 

**FURUNO (CYPRUS) LTD** 

**FURUNO CHINA CO., LTD. FURUNO SHANGHAI CO., LTD.** Shanghai, China www.furuno.com/cn

6-E-1607PDF Catalogue No. CA000001032